Exploring the Assets of Archives & Records

PRESENTED BY:
GOVERNMENT RECORDS SECTION
STATE ARCHIVES OF NORTH CAROLINA



Objectives

- What land records are at the State Archives?
 - ✓ State Agency Records
 - ✓ County Records
 - ✓ Special Collections
 - ✓ Digital Collections
- How do I search for these records?
- How do I get copies?



✓ State Agency Records

- Treasurer and Comptroller
- General Assembly
- State Board of Education
- Secretary of State



Secretary of State Records

Land Grants

- Entry
- Warrant
- Survey/Plat
- Patent/Deed

Entries


Granville District Entry Book, c. 1750

Gest elwith breek, where of land in Johnston Generally on Johnston Generally on John Still Great of Johnston How Delice)

James Brief bother 320 are fland in Polase formity on the Misself of Steely River of Art of Street, Including the Johnston of Brief breek, And sake for Conference of Brief Breek, And Johnston on Johnston County, being the Brief of the Senglement;


Be Shillippe I thuston, Caters be acres of Land in Johnston County, being the Sames Cane, but on the Ingle on the South of Misself of Phile of Street base acres of Land in Johnston County, being the James Cane, listen base acres of land in Johnston County, being the James Cane, listen base acres of land in Johnston County, being the Johnston Cane, being on the Johnston County, being the John Julison Base acres of Land in Street, so not to Include the Improvement, you to John Dukson Contex beand and both with the breek.

Surry County Entry Book, 1778




Warrants


Crown Warrant, 1753




State Warrant, 1778



Surv



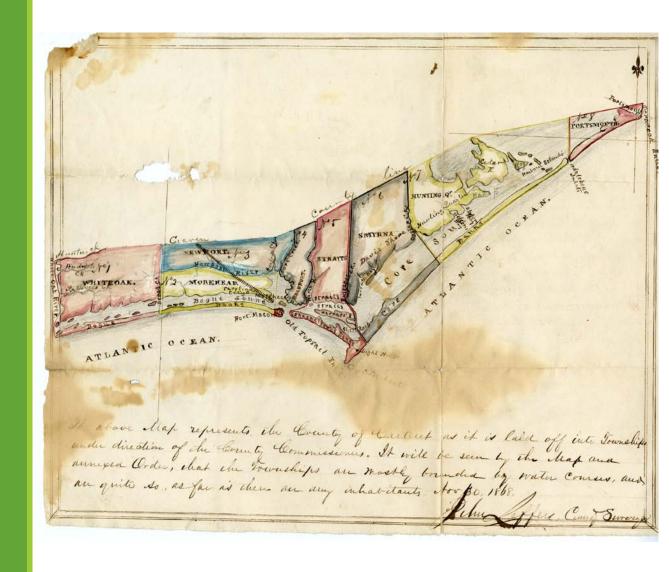
Record of Patent/Deed



Other Secretary of State Records


- Glasgow Land Fraud Records, 1798-1800
- Cherokee Ceded Land Survey Books, 1820 1827, 1837
- Oyster Bed Surveys, 1886-1888
- Register of Military Land Warrants, 1783-1841

boundary papers, 1749-1841





boundary papers, 1749-1841

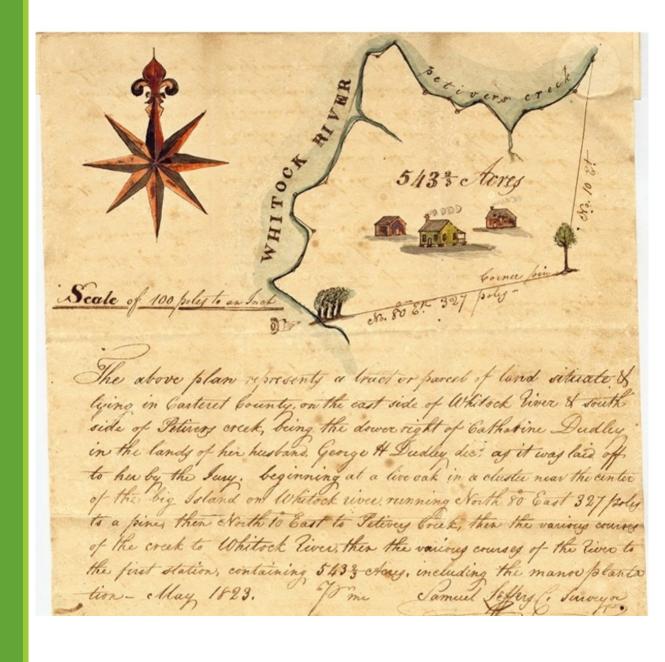




✓ County Records

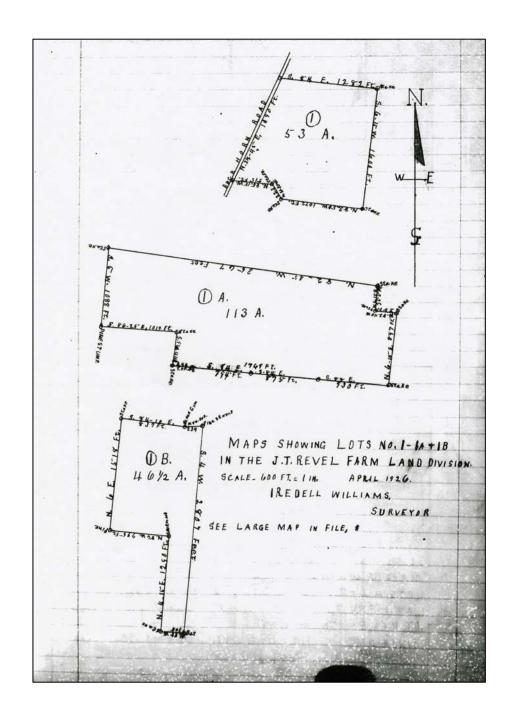
- Record of Deeds
- Court Records
- Tax Records

COUNTY RECORDS: record of deeds





COUNTY RECORDS: court records



Court Records


- Land Entries
- Inheritance of Land
- Land Disputes
- Sale of Land



COUNTY RECORDS: tax records

073	A List of 8	Taxe	ables	1000	he Yea	A 1770		
Masiers Mietrofi's of Family's andown	The state of the s		Malu		Staves	NO Camaga	Muly Votato.	
Buch Sul . Y	Thom as Baccus.	1.1.	hem.		and a		1.	

Masters Mistrel's of Family's and over	White Vacables	1	1	5	Female Slaves		100	1	Totalp.
Daceus Phomas Bunch Saul	Thomas Maccus.	1.1.	6am	/	an-und	- 1		2	1. 2
Boyd Milliam	Miliam Boyd 3	2	Red Invaside Sim Sach Sach Sach	1/4	Sude Sude Senny Brace	1		1	2
		1	Dich dam Peter Dich Trank		Senny Phili Cambile Holl Sue Silva	1	1.3	100	Junu S





✓ Special Collections

- Boundary Line Papers, 1789-1971
- Compass Notes & Surveyor's Books, 1850-1868
- •Eric Norden, 1869-1946



✓ Digital Collections

North Carolina Maps:

http://www2.lib.unc.edu/dc/ncmaps/?CISOROOT=/ncmaps

GIS Data:

http://digital.ncdcr.gov/cdm/home/collections/gis-data

NCOneMap:

http://www.nconemap.com/



North Carolina



Advanced Search | GeoSearch

SEARCH

Browse ▼

K-12

Interactive

Sanborn Maps


Learn More

About this Project *

North Carolina Maps

North Carolina Maps is a comprehensive, online collection of historic maps of the Tar Heel State. Featuring maps from three of the state's largest map collections -- the North Carolina State Archives, the North Carolina Collection at UNC-Chapel Hill, and the Outer Banks History Center -- North Carolina Maps provides an unprecedented level of access to these materials. North Carolina Maps contains more than 3,000 maps, ranging in date from the late 1500s to 2000, and including detailed maps for each of North Carolina's one hundred counties.

North Carolina Maps is made possible by the Institute of Museum and Library Services under the provisions of the Library Services and Technology Act as administered by the State Library of North Carolina.







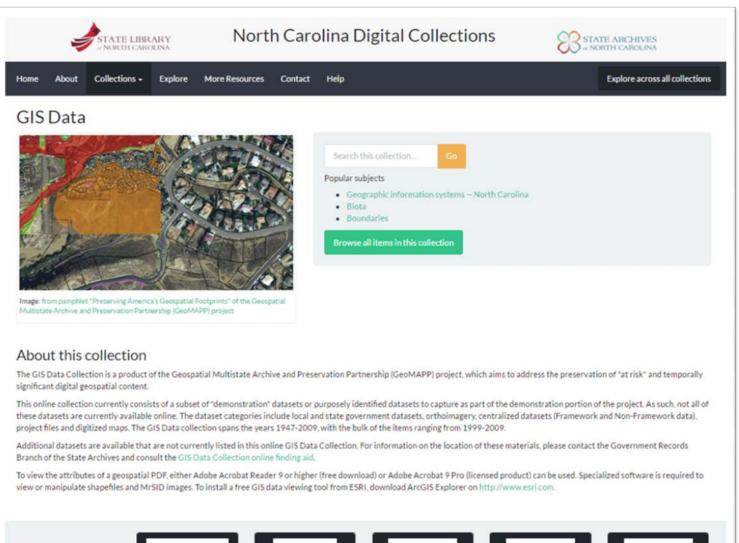


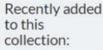
North Carolina State Archives North Carolina Collection Outer Banks History Center CDLA / DocSouth

Help Permissions Contact Home

Description	
Rating	Based on 0 rating(s)
Repository	North Carolina State Archives
Title	A plan of Mclenburg and portions of joining counties as laid down by a scale of five miles to an inch
Alternative Title	A plan of Mecklenburg and portions of joining counties as laid down by a scale of five miles to an inch
Date Published	1789
Date Depicted	1789
Creator - Individual	Graham, Joseph, 1759-1836.
Abstract	Manuscript map shows landowners, churches, iron works, "Indian Towns" mills, ferries. Map drawn by Major Joseph Graham, (1759-1836), January 16th, 1789.
Мар Туре	Property
Details	County Boundaries Creeks and Streams Landowners Mills Native American Settlements Businesses Places of Worship
Subject - Geographic	Mecklenburg County (N.C.)Maps.
Subject - Topical	Indians of North AmericaNorth CarolinaMecklenburg CountyMapsEarly works to 1800.
Places Depicted	Mecklenburg County (N.C.)
West Longitude	-81.3
East Longitude	-81.25
North Latitude	35.616667
South Latitude	34.5
Scale	1:316,800









Federal Land Ownership



County Boundaries




North Carolina Senate Districts



North Carolina House Districts



Fishing Designated Trout Waters



Home / Partners / Informational Partners / Geoarchiving Glossary / Research Topics / Project Docs / Presentations / Publications & Tools / Other Resources /Contact Us

Home

Partners

Informational Partners

Geoarchiving Glossary

Research Topics

Project Documents

Presentations

Publications & Tools

Other Resources

Contact Us

What's New

GeoMAPP Final Report: 2007-2011

GeoMAPP Key Findings and Best Practices

New GeoMAPP White Papers

Geoarchiving Business Planning Toolkit

Best Practices for Geospatial Data Transfer for Digital Preservation

Bagit and Esri ArcCatalog Demonstration Video (WMV format)

Best Practices for Archival Processing for Geospatial

About the Project

Project Summary

The GeoMAPP effort aimed to address the preservation of "at risk" and temporally significant digital geospatial content. Geospatial data layers containing information about land parcels, zoning, roads, and jurisdictional boundaries change regularly. Existing copies of these data are often at risk of being overwritten when updates or changes are made and these superseded snapshots of data are then lost for future use and analysis.

In March 2010, the GeoMAPP team released an interim report detailing the project's accomplishments from 2007-2009. Access the report here: GeoMAPP Interim Report: 2007-2009.

In December, 2011 the GeoMAPP grant and project concluded, and the GeoMAPP team released its final report summarizing the project's accomplishments from 2007-2011, specifically focusing on the second phase of the project from 2010-2011.

Access the report here: GeoMAPP Final Report: 2007-2011.

Project Objectives

- Explore advanced methods to provide access to and ensure the long term preservation of archived geospatial content.
 Develop business planning tools and decumentation to support the creation of materials to solicit or maintain.
- Develop business planning tools and documentation to support the creation of materials to solicit or maintain sustainable funding for geoarchiving programs.
- Continue outreach to local, state, and federal geospatial data creators and national GIS and archives bodies and industry to highlight the issues of data preservation.
- Continue documenting best practices and lessons learned from technical explorations and outreach efforts.

Project Partners

GeoMAPP was a partnership between the Library of Congress and state geospatial and archives staff from North Carolina, Kentucky, Montana, and Utah. For more information about the project partners, click on the *Partners* link to the left.

Connect with GeoMAPP





GeoMAPP Quarterly Newsletter

Sign up for the GeoMAPP quarterly newsletter.

View the GeoMAPP Newsletter archives.

GeoMAPP Brochure (2011)

Download the new 2011
GeoMAPP brochure describing
the importance and challenges for
preserving geospatial content,
and listing tools developed by the
GeoMAPP team to address these
challenges:
Preserving America's Geospatial
Footprints

Other Online Resources

- www.NClandgrants.com
- www.FamilySearch.org
- www.ancestry.com
- Register of Deeds websites

Searching

Online Catalog MARS (→ AXAEM):

http://mars.archives.ncdcr.gov/

Finding Aids on website:

http://archives.ncdcr.gov/Public/Finding-Aids/

• County Records Guide on website (2002 edition):

http://archives.ncdcr.gov/Portals/3/PDF/guides/CO G UIDE.PDF

Reference Staff

archives@ncdcr.gov



MARS

MARS MANUSCRIPT AND	Archives Reference S North Caro	SYSTEM DLINA STATE ARCHIVES	~ history for all the people ~
MARS Home	<u>Help</u>	Contact Us	Mobile Version
Search Text: Class, Collection, Series:		Browse	Basic Search Advanced Search Search by Call Number
Location of materials:		biowse	25 Items per Page ▼
State Archives (Raleigh)			
 ✓ State Archives (Raleigh) ✓ Outer Banks History Cent ✓ Western Regional Archive 			Sort by Hierarchy ▼

http://mars.archives.ncdcr.gov/

State Archives of North Carolina

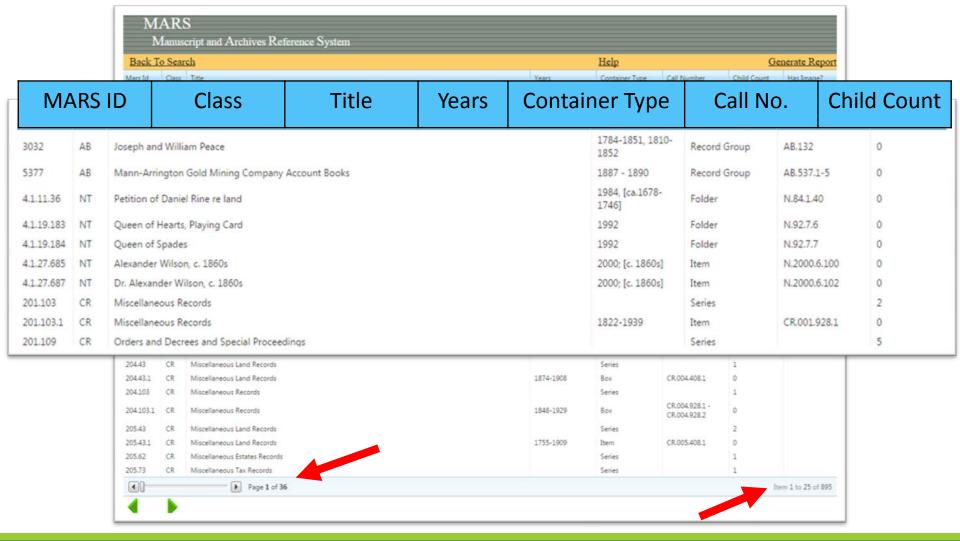
Contact Us

Department of Cultural Resources

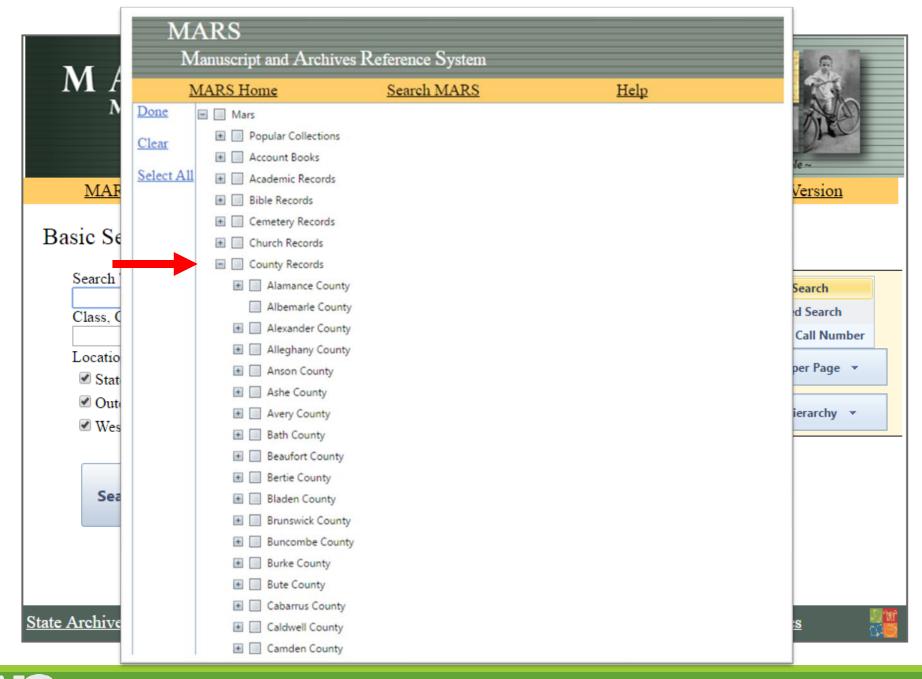


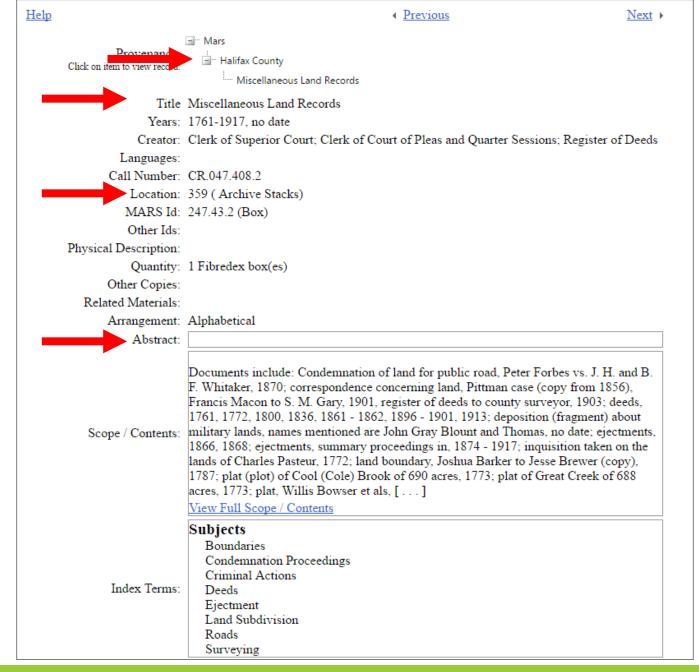


MARS









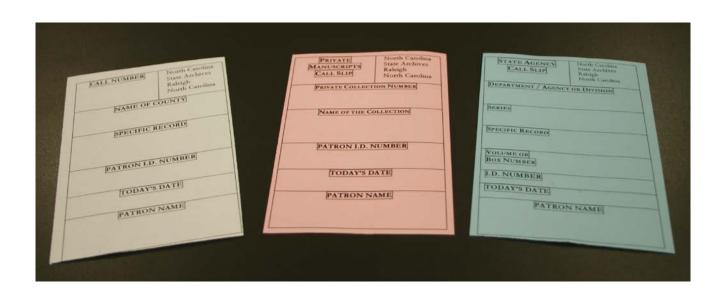


Help		• Previous	Next >
	■ Mars		
Provenan	Secretary of State Record Group		
Click on item to view rec		of Survey, and Related Records	
	Haywood County	7	
т	itle File No. 591. William Shelton and Jo	hn I Smith	
	ars: 1842, 1846	in L. Sinui	
25	Office of Secretary of State		
Creat	Office of the Secretary		
Languag			
	per: \$.108.730		
	on: 97-102 (Archive Stacks)		
	Id: 12.14.71.591 (Folder)		
Other I			
Physical Descripti	on: ity: 3 Item(s)		
Other Copi			
Related Materia			
Arrangeme			
Abstra	4		
Scope / Conter	ats:		7
	Personal Names		
	Shelton, William		
Index Terr	smith, John L.		
	Geographical Names Hogback Fork		
	Tuckasegee River		
Source / Don			
	ote: —		
Use Restrictio	ns: Records may be reviewed on film. Or	riginal records may only be used by permission of the State	Archivist.
	Lar	nd Grant Information	
Acres: 1	00		
Grant No. 4			
Issued: I	Dec. 24, 1846		
Surveyed			
Warrant No. 1	545	Entry No:	
Entered 1	Nov. 5, 1842	*	
Book No. 1		Page No:	436
Location	On Tuckaseegee River the Hogback fork o		
Remarks			



On-Site Searching

- Register
- Complete Call slips





Obtaining Copies

Public:

General inquiries may be directed to archives@ncdcr.gov or the main Search Room phone number, 919-807-7310. Email requests will receive a follow up response within 24 hours. Researchers may request copies of records through http://req.archives.ncdcr.gov/ or visit our Search Room to view records in person. Copy costs apply.

Law firms, paralegals, or land surveyors:

Contact the head of Public Services, Doug Brown at doug.brown@ncdcr.gov or 919-807-7304. If he is unavailable, law firms can call 919-807-7350 to be routed to an available archivist. Copy costs apply.

Clerks and Courthouse Staff:

Email <u>records@ncdcr.gov</u> or call 919-807-7350 to be routed to an available archivist. To aid with retrieval, please use the email subject line "Courthouse Request" and provide any available indexing information, such as county, name, filing date, book and page number, and file number.



Contact Us

Email: archives@ncdcr.gov

Phone: 919-807-7310

Physical Address: 109 E. Jones Street, Raleigh

Search Room Hours:

Sunday & Monday: Closed

Tuesday - Friday: 8:00 a.m. - 5:30 p.m.

Saturday: 9:00 a.m. - 2:00 p.m.

Website: www.archives.ncdcr.gov

Blog: https://ncarchives.wordpress.com/

